Qfield Data Collection Strategies

Matthias Kuhn

@_mkuhn matthias@opengis.ch



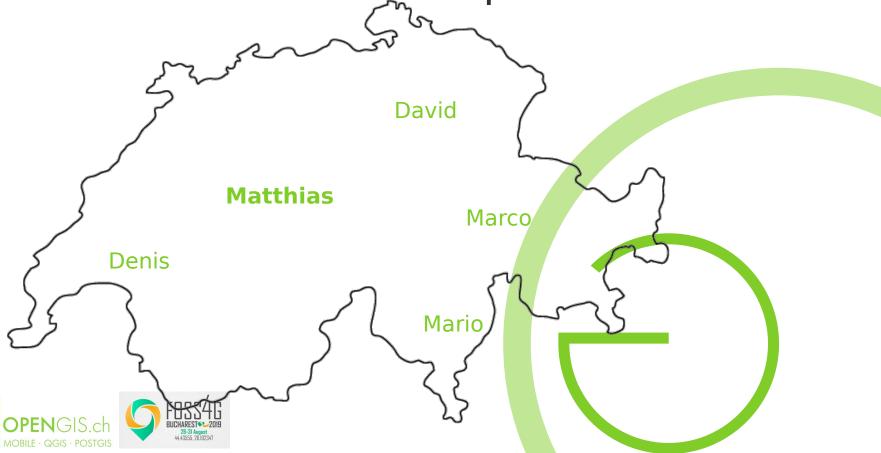






OPENGIS.ch LLC

Opensource geospatial experts at your doorsteps



Our team today









Before we start: What is Qfield?

A field data collection app

The power of QGIS rendering

Support for custom forms









Before we start: What is Qfield?

Adding and editing spatial and non

spatial data

GPS integration

Support for relational data models

Matteo



Biologist

Works on his own

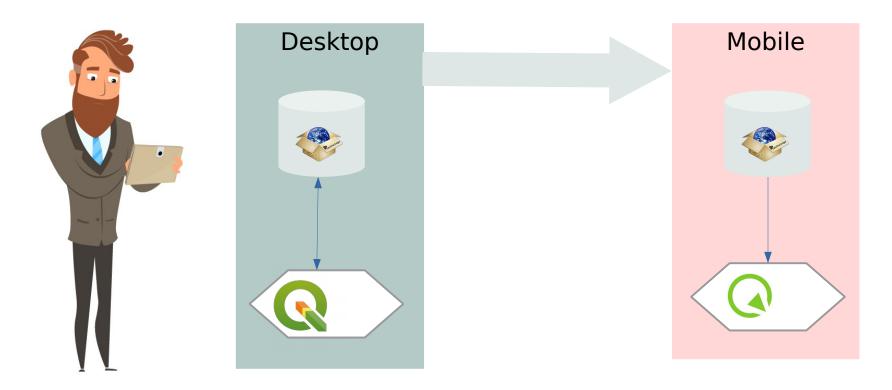
Internet connection is not guaranteed

« I need to know where I am and to check the local soil type »





Single user read only







Maya



Beekeeper

Works on her own

« I want to keep track of the

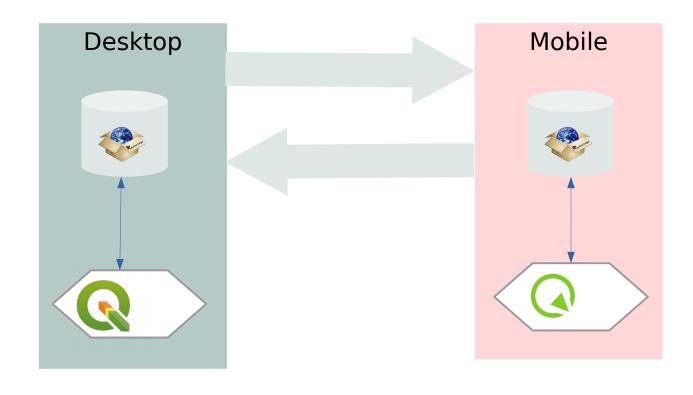
hive's productivity and sanity »





Single user data collection









Flurin



Forestry manager

Has a team of 30 field workers

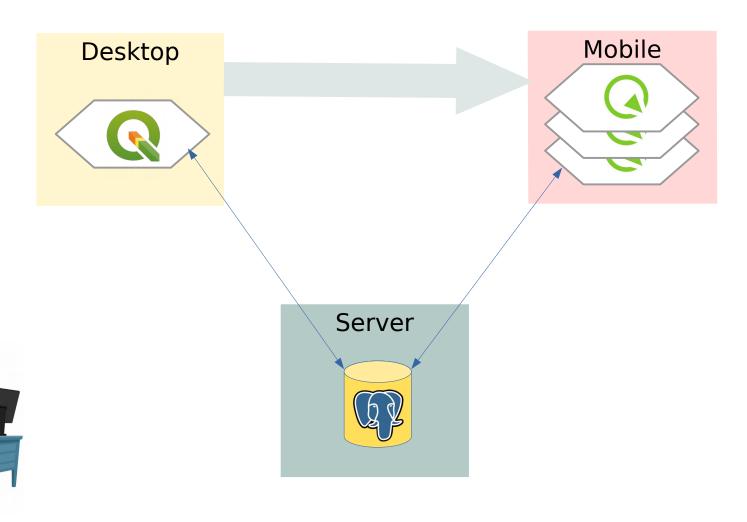
All the area has at least 3G data coverage

« I need to make sure that all our forest plots are regularly checked, are safe and the invoicing for work performed is done »





Multi user live editing







Nadia



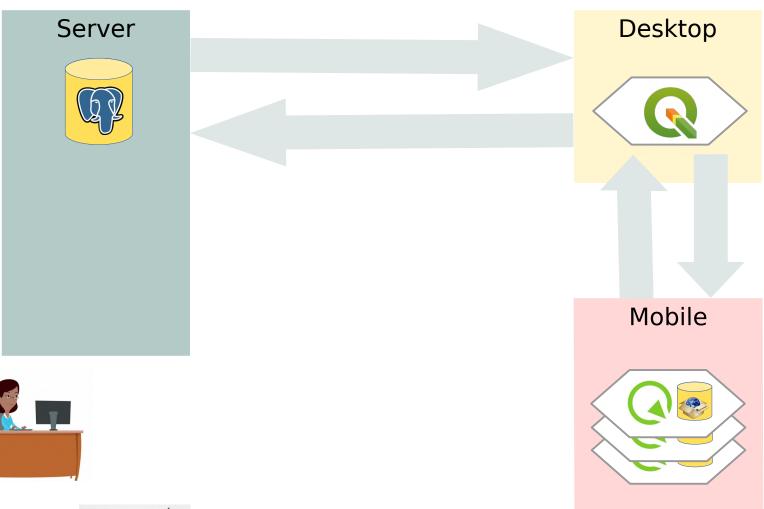
Fiber network management

Has a team of 381 field workers

« I need to take care of the stability of the network and the accuracy of the subscribers »









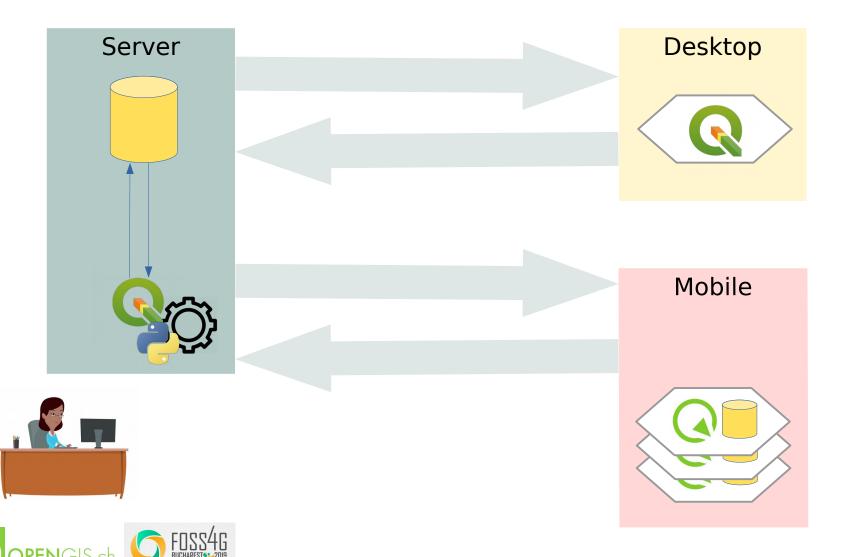




It would be nice if not every user would have to use QGIS





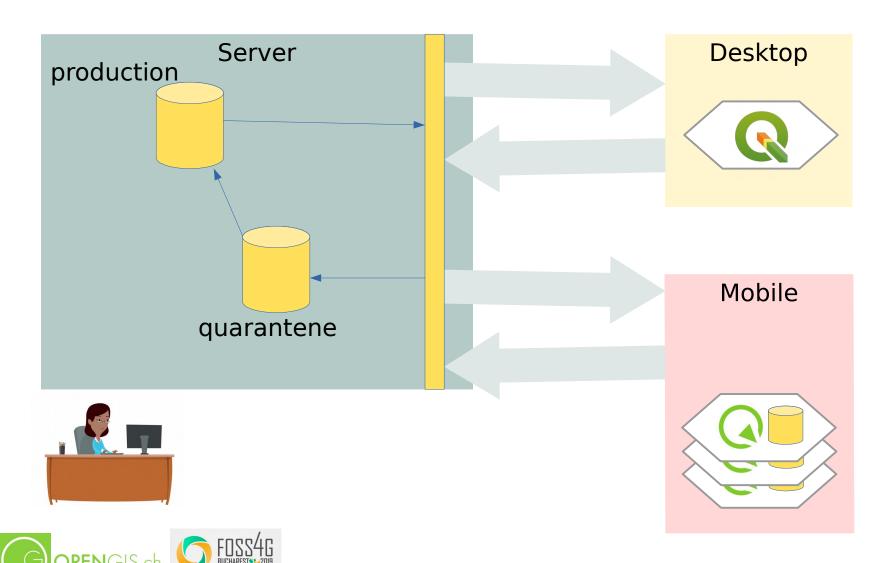




We need Q/A and semi-automatic verification







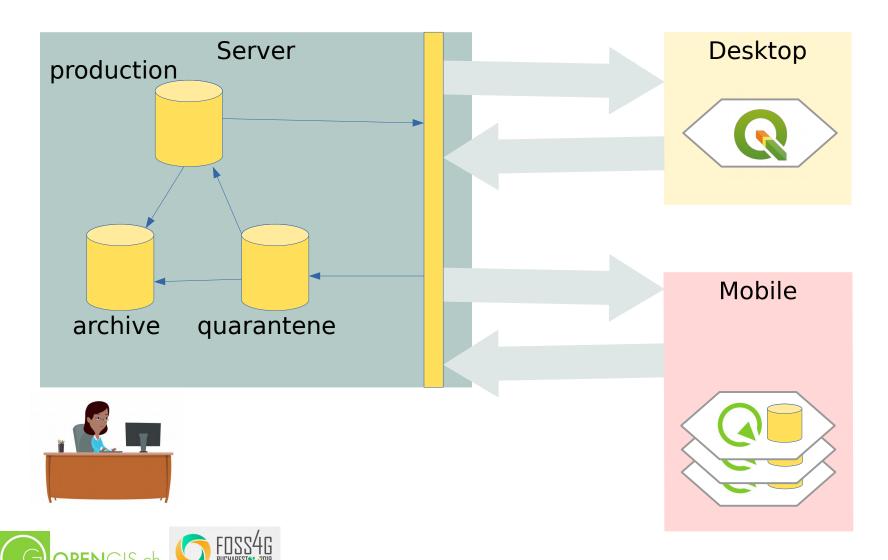
We need an audit trail for our database











QFIELD.CLOUD







Qgis Love - Crowdfunding



www.opengis.ch/qfield-love





Mulţumesc







QGIS on the Road

30. AUGUST 2019 2 PM - BOLERO ROOM







